Capacity Building in MEBM: sea-enclosing and land-reclamation in developing countries

Su Jilan* and Liu Hui[§]

* Second Institute of Oceanography, State Oceanic Administration §Yellow Sea Fisheries Res Inst, Chinese Academy of Fishery Sciences

Expert Group Meeting on Oceans, Seas and Sustainable Development: implementation and follow-up to Rio+20

2013-04-19

IOC Criteria and Guidelines on the Transfer of Marine Technology

Refers to instruments, equipment, vessels, processes and methodologies required to produce and use knowledge to improve the study and understanding of the nature and resources of the ocean and coastal areas, including:

- Information and data, in a user-friendly format, on marine sciences and related marine operations and services;
- Manuals, guidelines, criteria, standards, reference materials;
- Etc.

Bullet points

 In rapid large-scale coastal development, alarming degradation of coastal and ocean ecosystems can result because of inadequate governance and insufficient science-based planning on, e.g.

sea-enclosing & land-reclamation

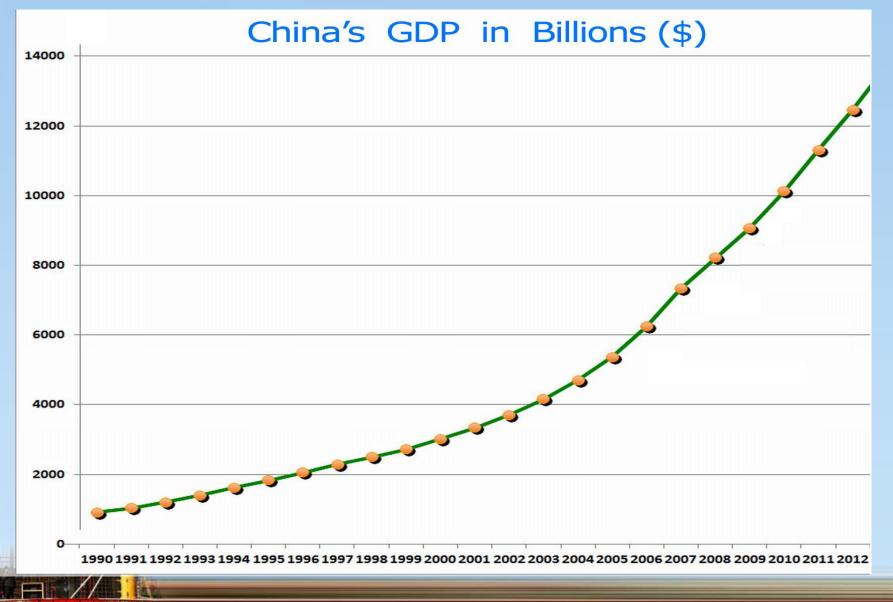
 Call on the UN to prepare the developing countries to face the impending rapid expansion of their coastal economy by building up knowledge on the value and fragility of their coastal and marine ecosystems.



- 1. China's ocean and coast under multi-stress
- 2. Sea-enclosure and land reclamation last straw?
- 3. MEBM what China has and how it works
- 4. Foundation for MEBM capacity building needs

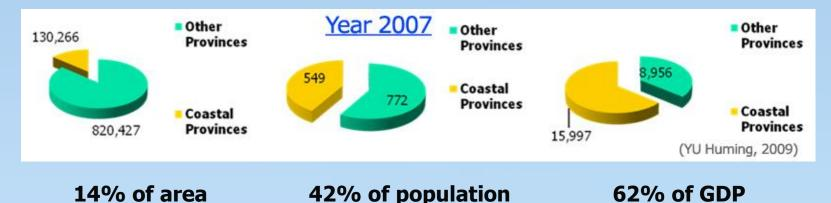


China's phenomenal economic growth



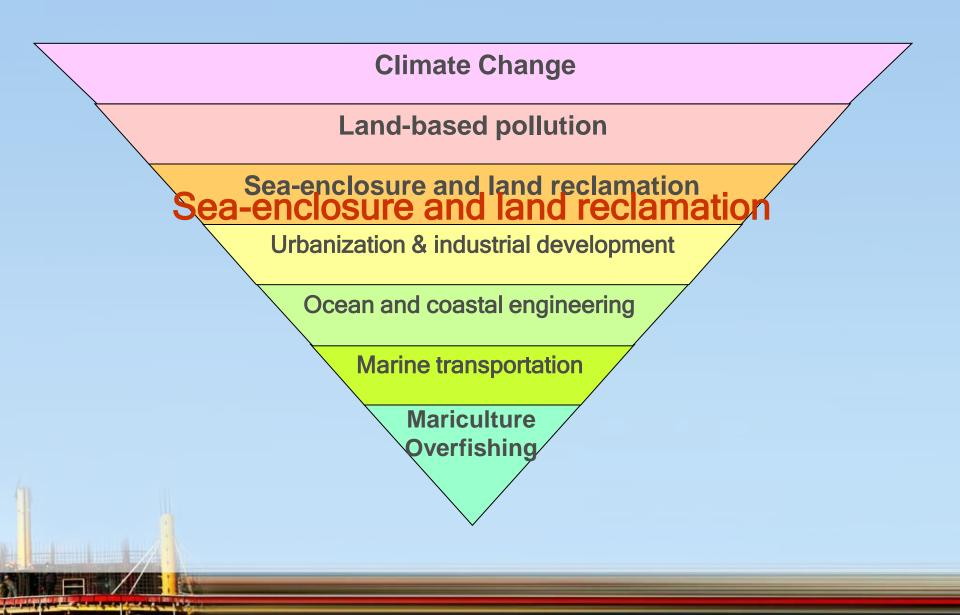
Significance of ocean & coastal economy

- Development in coastal areas (urbanization & industries)
 ---- main driver of China's rapid growth
 - Contribution from coastal provinces (including metropolis)

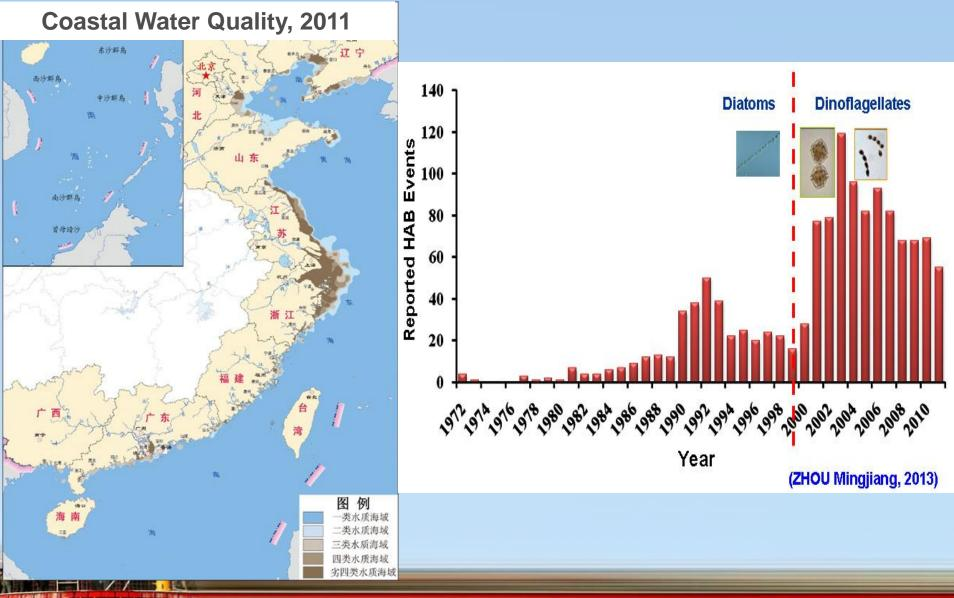


 Among the ocean sectors, marine transportation, port construction, offshore oil & gas, and shipbuilding
 ---- important direct role in China's economy

Severe stress on ocean/coastal ecosystems



Serious eutrophication and frequent HABs

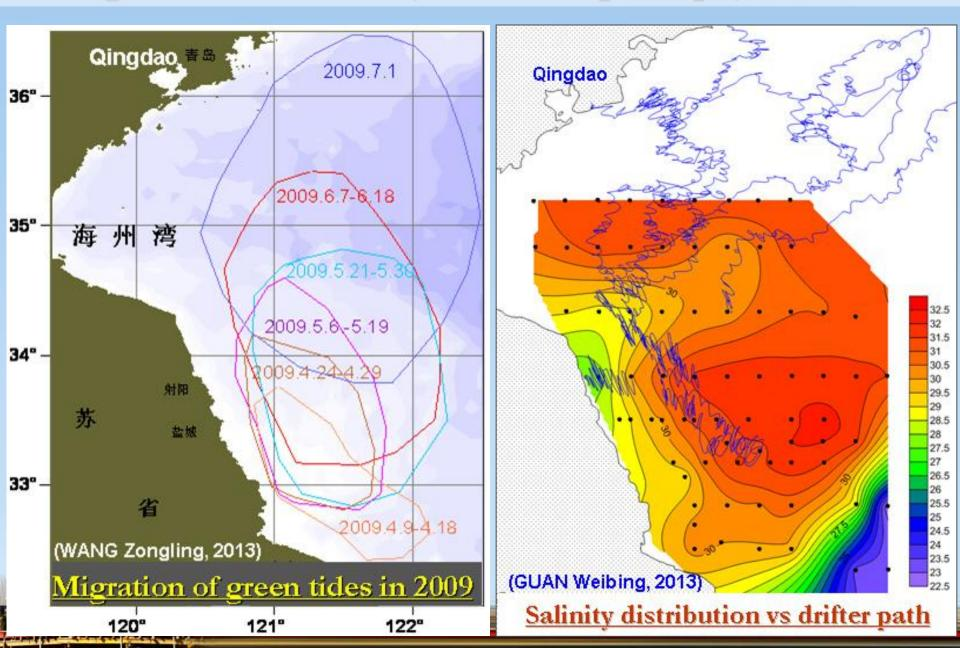


Large-scale seaweed (Enteromorpha sp.) outbursts

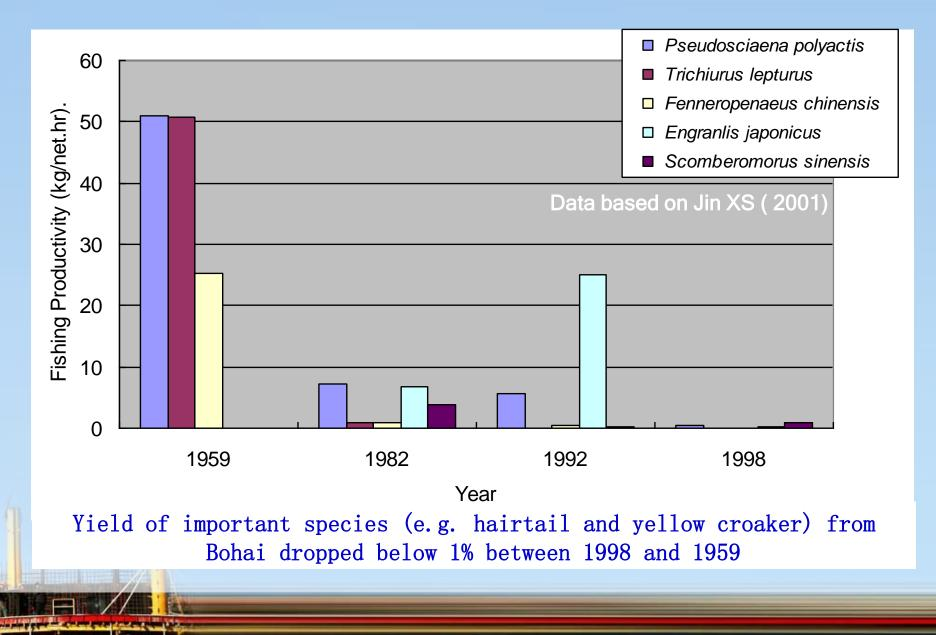




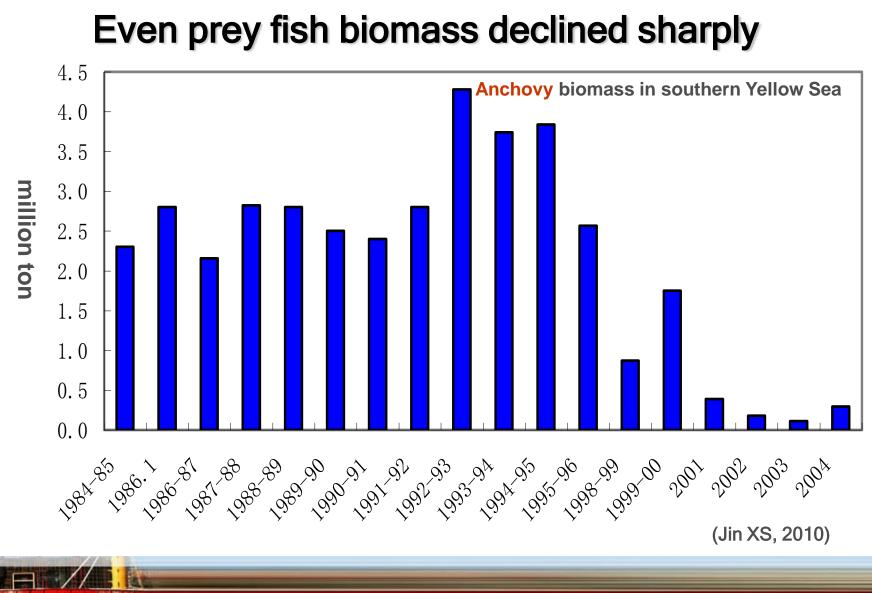
Large-scale seaweed (Enteromorpha sp.) outbursts



Dwindling important fishery stock



Dwindling important fishery stock



and a sub- of the second s



- 1. China's ocean and coast under multi-stress
- 2. Sea-enclosure and land reclamation last straw?
- 3. MEBM what China has and how it works
- 4. Foundation for MEBM capacity building needs



Coast/Sea use boosting China's economy

- With strict laws prohibiting conversion of agricultural lands for other uses, the dilemma of shortage in land-resource facing the need for continuing growth in economy/population in coastal areas
- Fueled by both the <u>low cost</u> in land reclamation and a <u>lack of appreciation</u> of the eco-function value of marine ecosystems, sea-enclosure and land reclamation widely adopted by local governments as an effective measure to address this dilemma



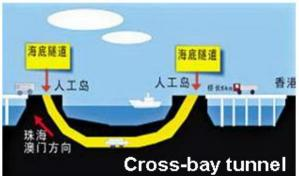
Current trend of coast/sea use in China



Offshore o













Evolution of sea-enclosure & land reclamation

Four stages since 1950:



1980s~1990s aquaculture





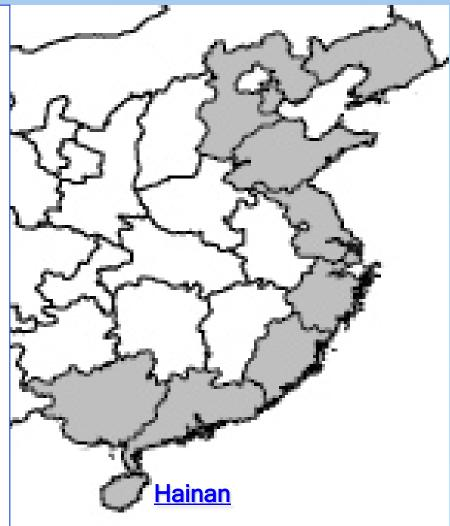
1990s~**port**, **industry**, **urbanization**



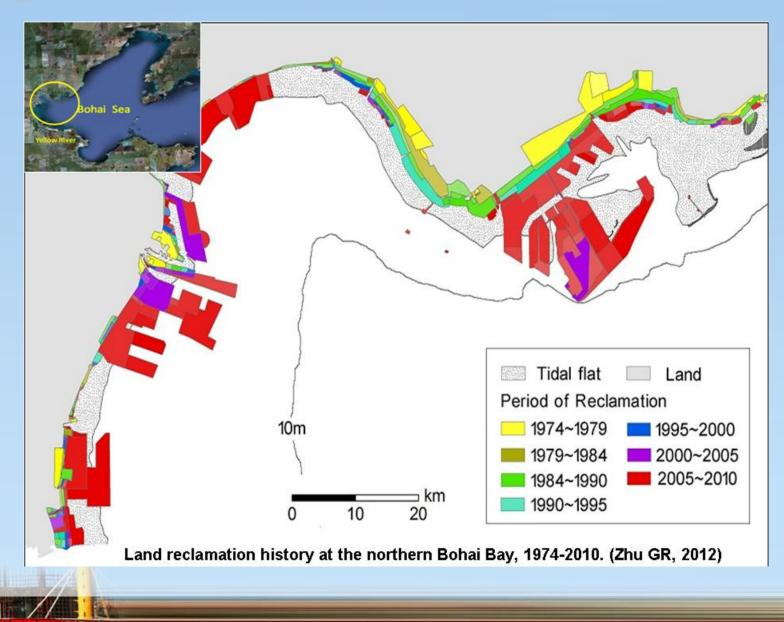
And the second s

Evolution of sea-enclosure & land reclamation

- 2008 statistics: a total area of 13,380 km² reclaimed since 1949 (over 50% of the coastal wetlands or about 40% the size of Hainan Province);
- Recent technology advances accelerated the reclamation pace: insufficient time for the marine ecosystems to adapt to the changes, leading to serious deterioration

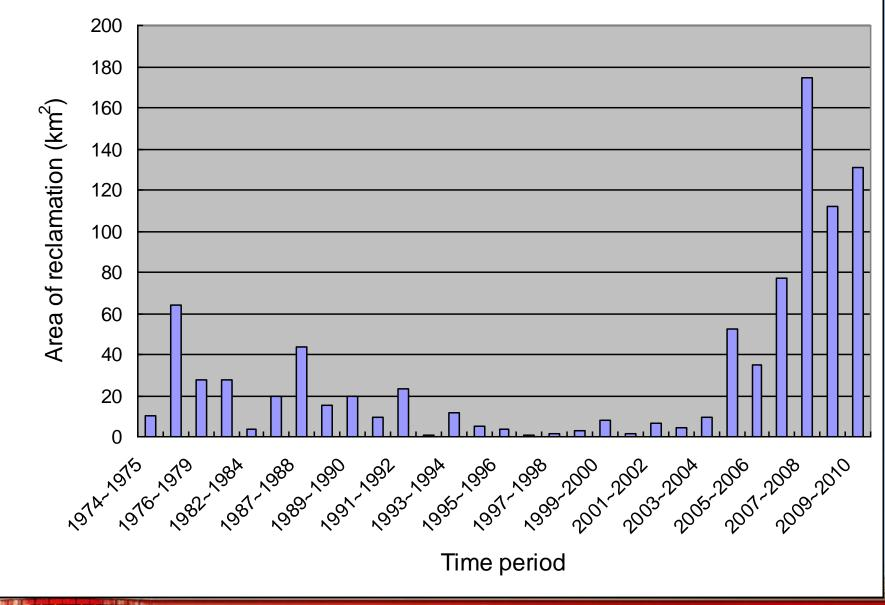


E.g. Recent reclamation at northern Bohai Bay



and the second se

E.g. Recent reclamation at northern Bohai Bay



E.g. Sea-enclosure in Laizhou Bay

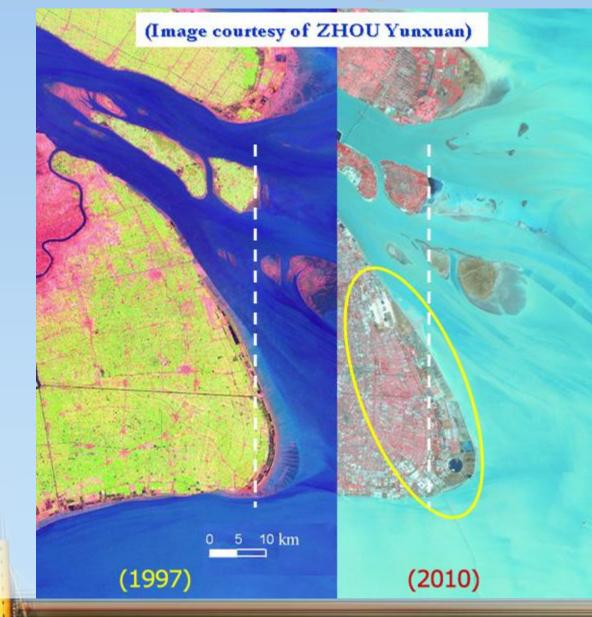


Laizhou Bay

£

6 莱州市

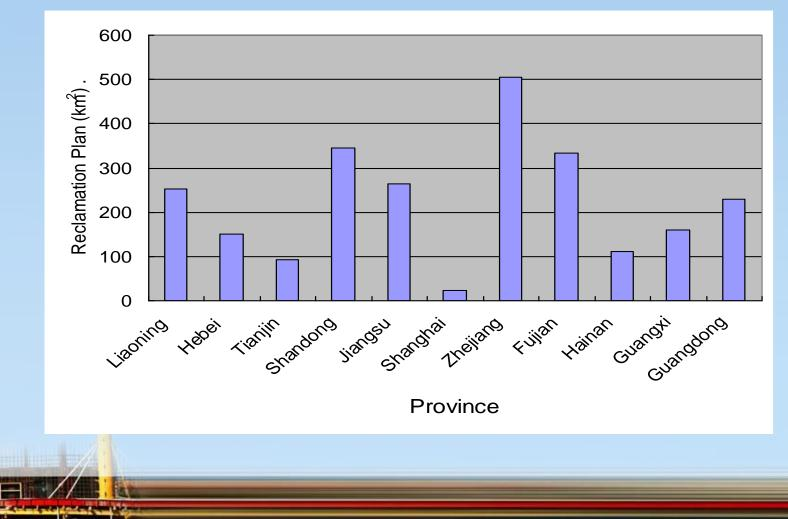
E.g. Land reclamation at Cape Nanhui, Shanghai



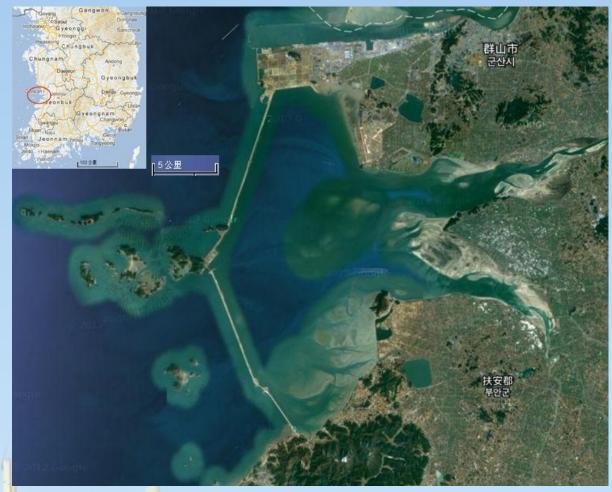
and the second s

Another 2500 km² reclamation for next 10 years

Though aware of the detrimental effects of rapid large-scale reclamation, the State Council, under the pressure for development, recently approved a coastal reclamation plan of 2469 km² over the next ten years



E.g. China is not alone!



Across the Yellow Sea, ROK's Saemangeum project reclaiming 7 times the size of Manhattan by a 33-km sea dyke to convert 400 km² of wetlands for development

E.g. China is not alone!



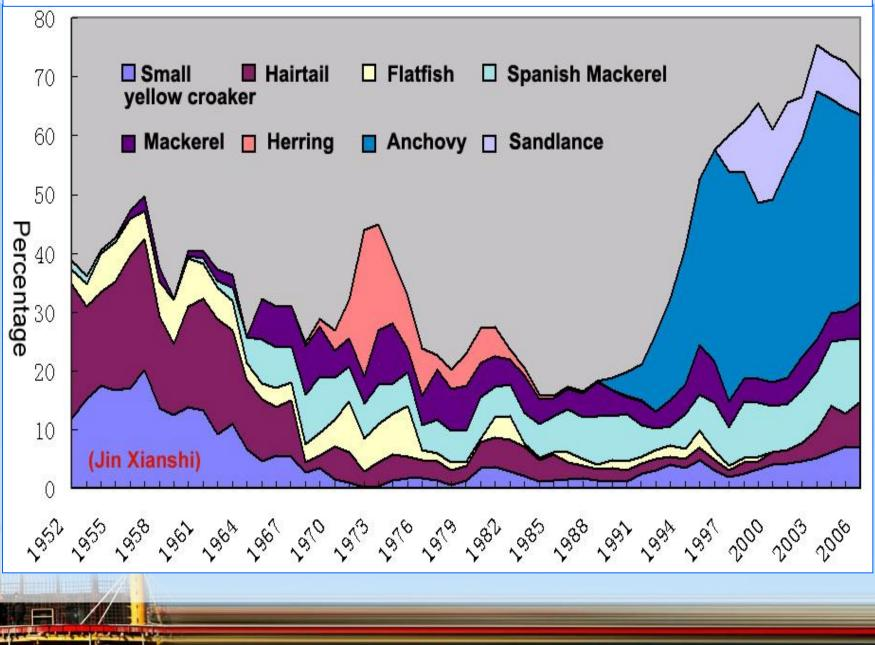
the second se

Impact of reclamation on wetland ecosystems

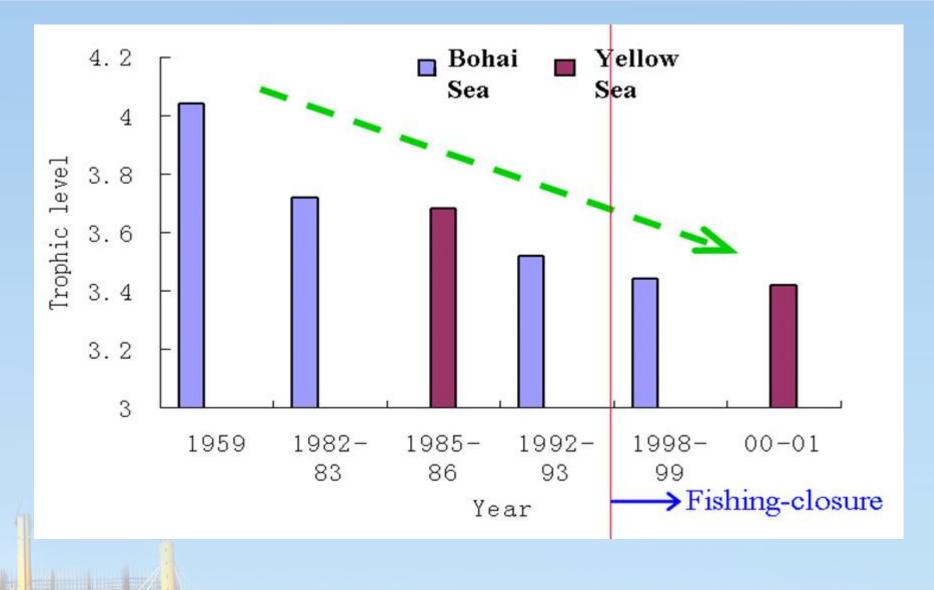
Ecosystem services severely compromised

- Destruction of habitats and nursery grounds for fish
- Benthic organisms biomass and diversity reduced
- Shrinking habitat and feeding ground for shorebirds
- Water purification ability compromised
- Destruction of coastal landscape diversity
- Hydrodynamic changes leading to changes in ecosystems in the bay or coastal sea
- Decline of carbon storage
- Reduced capability in natural hazard mitigation

Decline in high-value fishery species in the Yellow Sea

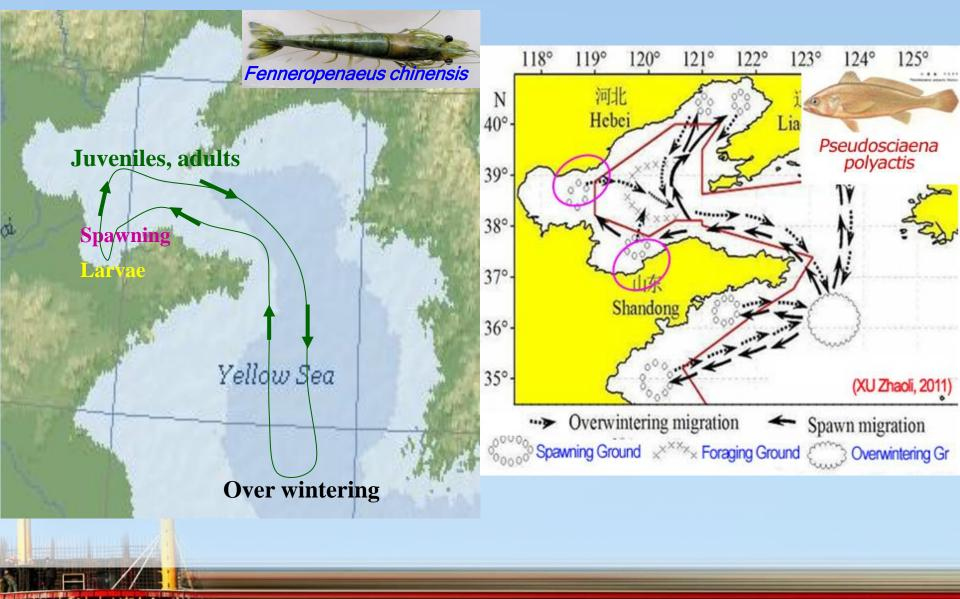


Progressively lower trophic level in yield



and the second s

One key factor for dwindling fishery stock



The second s



- 1. China's ocean and coast under multi-stress
- 2. Sea-enclosure and land reclamation last straw?
- 3. MEBM what China has and how it works
- 4. Foundation for MEBM capacity building needs



In a way, China does practice MSP



Contraction of the second s

In a way, China does practice MSP

Marine Functional Zoning (MFZ)

- **Basis for** ocean and coastal management in China
- Based on Marine Environmental Protection Law (1999)
 & Sea Use Management Law (2001)
- Consists of 3 Marine Use Management Systems
 - The right to the sea-use authorization system
 - The marine functional zoning system
 - The user-fee system

Classification of marine functional zones

8 categories

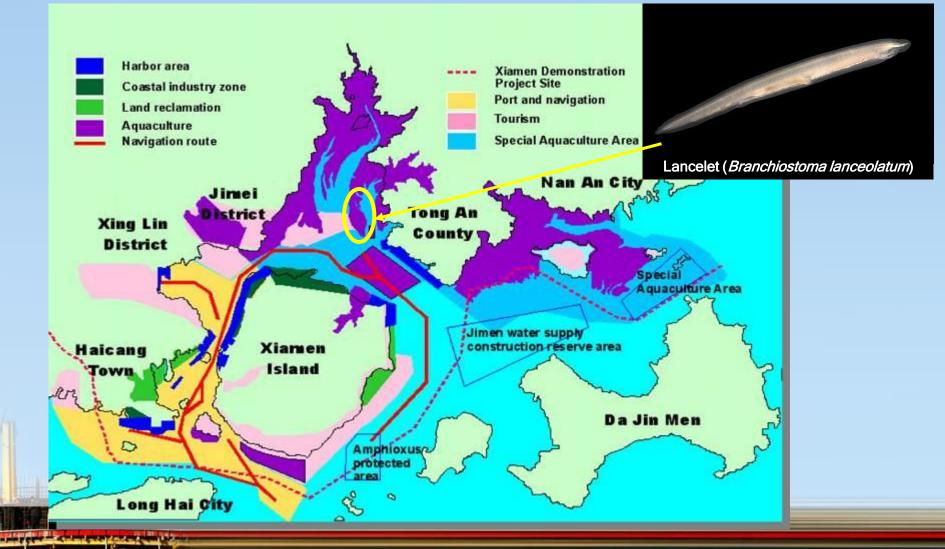
- Agriculture and fishery (including aquatic germplasm resource conservation)
- Port and shipping
- Industry and urbanization
- Mining and energy
- Tourism and recreation
- Marine protected area
- Special use
- Reserved area

Also 5 regions with 29 key areas



Does China's MFZ work?

Xiamen's Integrated Coastal Management Recognized largely as a successful example



Does China's MFZ work?

However, from the nationwide perspective, MFZ is not working properly or needs strengthening & improvement!

Shortcomings identified in MFZ

- Zoning based on resource development functions of the ocean and coasts, rather than on ecological functions, such as critical habitat
- Lack of guiding principles for zoning allocation to users, leading to difficulties in implementation
- Priority in zoning often **favors development** instead of protection no matter how urgent conservation is needed
- Additional problems:
 - Enforcement often weak
 - MFZ frequently changed after issuance, e.g. due to coastal reclamation expansion;

Based on FangQH et al (2011)

Shortcomings identified in MFZ

In essence, in China's MFZ

- Science or ecosystems not properly represented
- Ecosystem services and MEBM criteria (including mitigation/restoration measures) only partially reflected in management procedures.



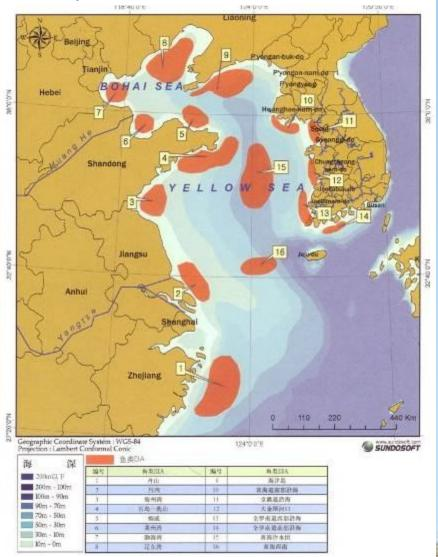
There is also the Yellow Sea LME Program

 Stressors on the ecosystem: <u>Key</u>: overfishing & unsustainable mariculture

<u>Additional</u>: land-based pollutants and loss of coastal wetlands (over 40 percent)

- Stress indicators on ecosystem: <u>Primary</u> - alteration in fishery <u>Others</u> - HABs & jellyfish bloom
- Habitats for important fish: largely identified, except for their critical habitats like nursery grounds

Important fish habitats identified



China does have experience in EBM

- During the period of great agriculture expansion,
 - large areas of forests & lakes converted to farmland
 - over-grazing on pastureland
- Frequent disasters resulted from such abuses :



- Now, China has implemented mitigation measures
 - Returning farmland to forests / lakes
 - Limiting or periodic ban of grazing on grasslands
 - etc

China's terrestrial experience not translated to ocean

- Value of marine ecosystem services not fully recognized by the public, including the administration
- Inadequate mitigation/protection measures on marine functions
 - E.g. an often repeated statement on reclamation is "Turning wasteland into useful lands"



China's terrestrial experience not translated to ocean

Who is to blame for such a deplorable reality? No doubt us Chinese scientists share part of the onus But my appeal today is to the Secretary-General or ICP of UN





- 1. China's ocean and coast under multi-stress
- 2. Sea-enclosure and land reclamation last straw?
- 3. MEBM what China has and how it works
- 4. Foundation for MEBM capacity building needs



Experience from China demonstrates

- Developing countries will soon face rapid development along their coasts, likely resulting in sea-enclosing and land reclamation. Their coastal and marine ecosystems will then be under tremendous pressure, which will not only endanger the health of their own seas but also the global ocean.
- In essence, this is no different from what SIDS are facing in terms of development in tourism and fishery.



Experience from China demonstrates

MEBM will only work if there is (1) a good understanding by the public and administration of the values of the services provided by the marine ecosystems and (2) some basic information about such ecosystems, including biodiversity and critical habitats



Question for UN Capacity Building Program

Should the policy be

- to lend assistance on MEBM to the developing countries when problems arise, ie, when they are encountering eco-safety problems in the process of rapid development along their coasts? or
- 2. to prepare the developing countries to face the impending rapid expansion of their coastal economy by building up **now** their knowledge on the value and fragility of their coastal and marine ecosystems, ie, a more proactive and fundamental way?



THANK YOU



and a second sec